

N. 204,60 m

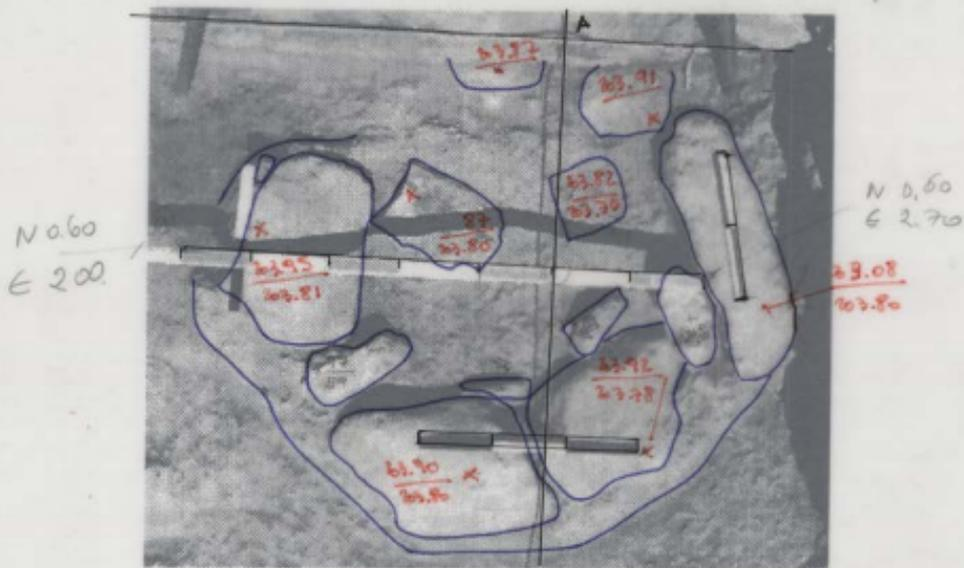
Kh 94

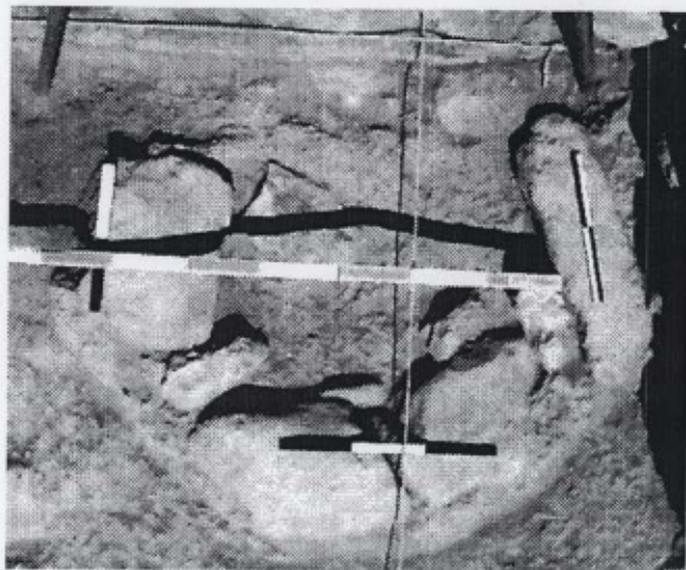
Locus 935

32/28

H = 204.40

sol 933

N. 100
A E. 2.50N
↑



818/97

khinkitia

32/28

loc 935

X

④



↓ N

KH 197

03/18/97

327788

loc 925
335

23.97

A N 110

E 245

x

y

B N 163

E 245

x 055

y

C N 167

E 165

x 038


y 080

D N 110

E 168

x 047

y 048



Kh 97

9 / 8 / 97

32/28

loc 935



KL 93. 13/8/93 N ←

locus 899.

1/10

H = 20568

22/28 21/29 31/28

locus 18

370, 170

S 145

locus 898

204.20
204.09

204.28
204.07

Soil investigated
attention
= to base of
(of horizon)

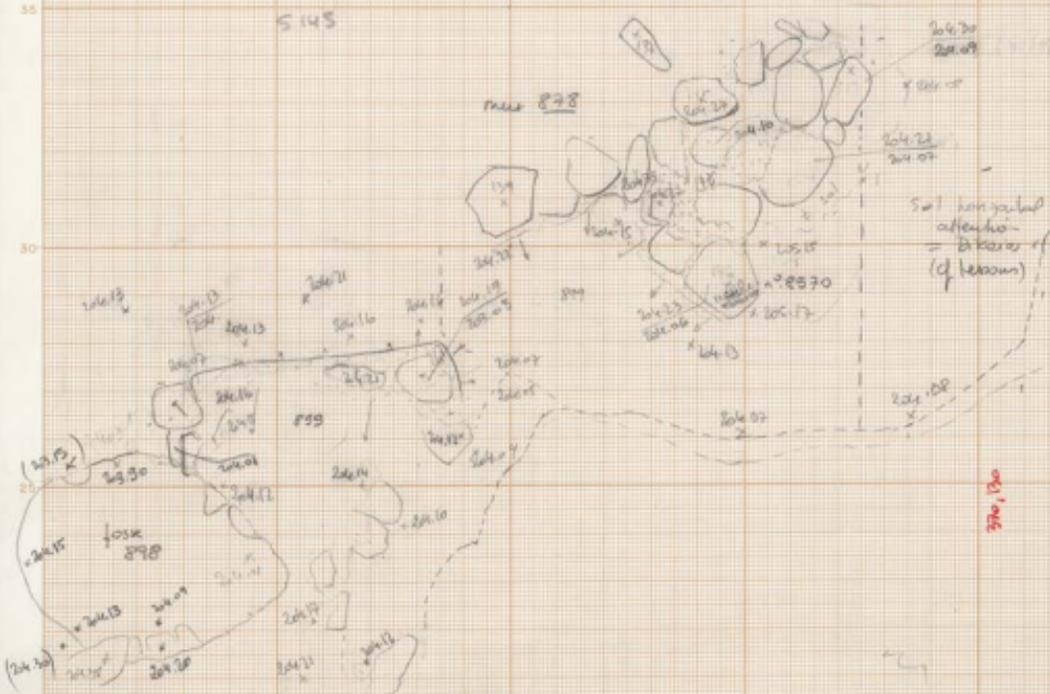
205.15

205.70

206.12

206.08

370, 130



LES PAPIERS CARBON - FRANCE

12/94

1:20

exc. entre 5145
5141

17/8/94 (1,2)

21/8/94 (3)

24/8/94 (4)

25/8/94 (5)

26/8/94 (6,7)

1 =

2 = 5265

3 = 7278

4 = 9308 and 93

5 = 9345

6 = 9353

7 = 9324

(2) - very black, ashy layer, like dirt

?

C

D

N ↓

204,05 m

5145

LES PAPIERS CANSON - FRANCE

Archives de la Maison Archéologie & Ethnologie. TOUS DROITS RÉSERVÉS. Reproduction strictement réservée à un usage privé.

Ku 95 X 4/8/95

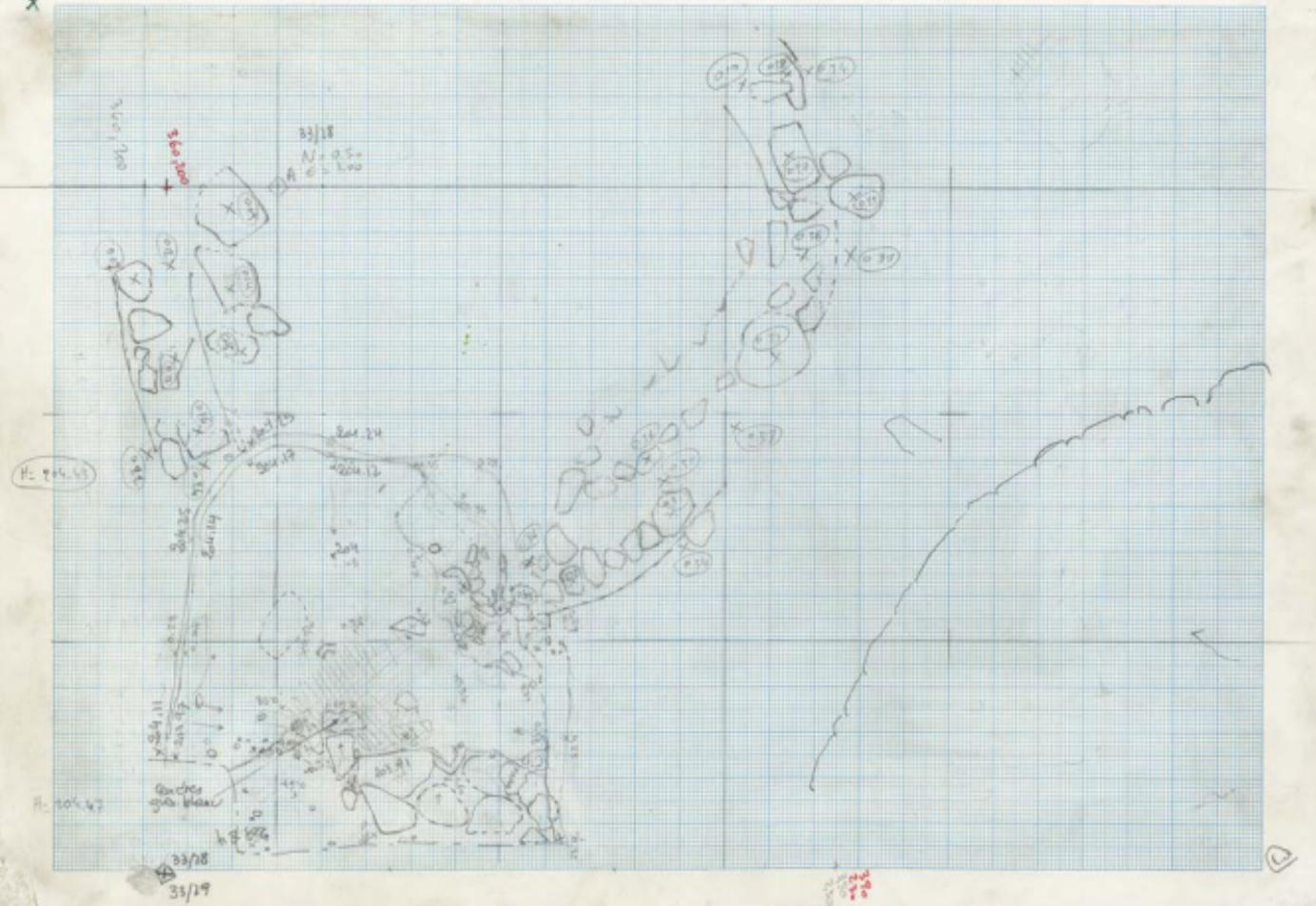
1/20

loc 891 niv D. / 5143

Casé 33/28

→ N

X



KL 97

32/28

10/8/97

1:10

= 204.23

e 885 sd 933

Locus 935

5145

828

5145

H = 204.23

8

016

935

cuvette

824

5146

84 K97

11 left 97

1/10

N 21/2 82/28 elolo - curche kol

1112

1113

1114

(007)

01 99

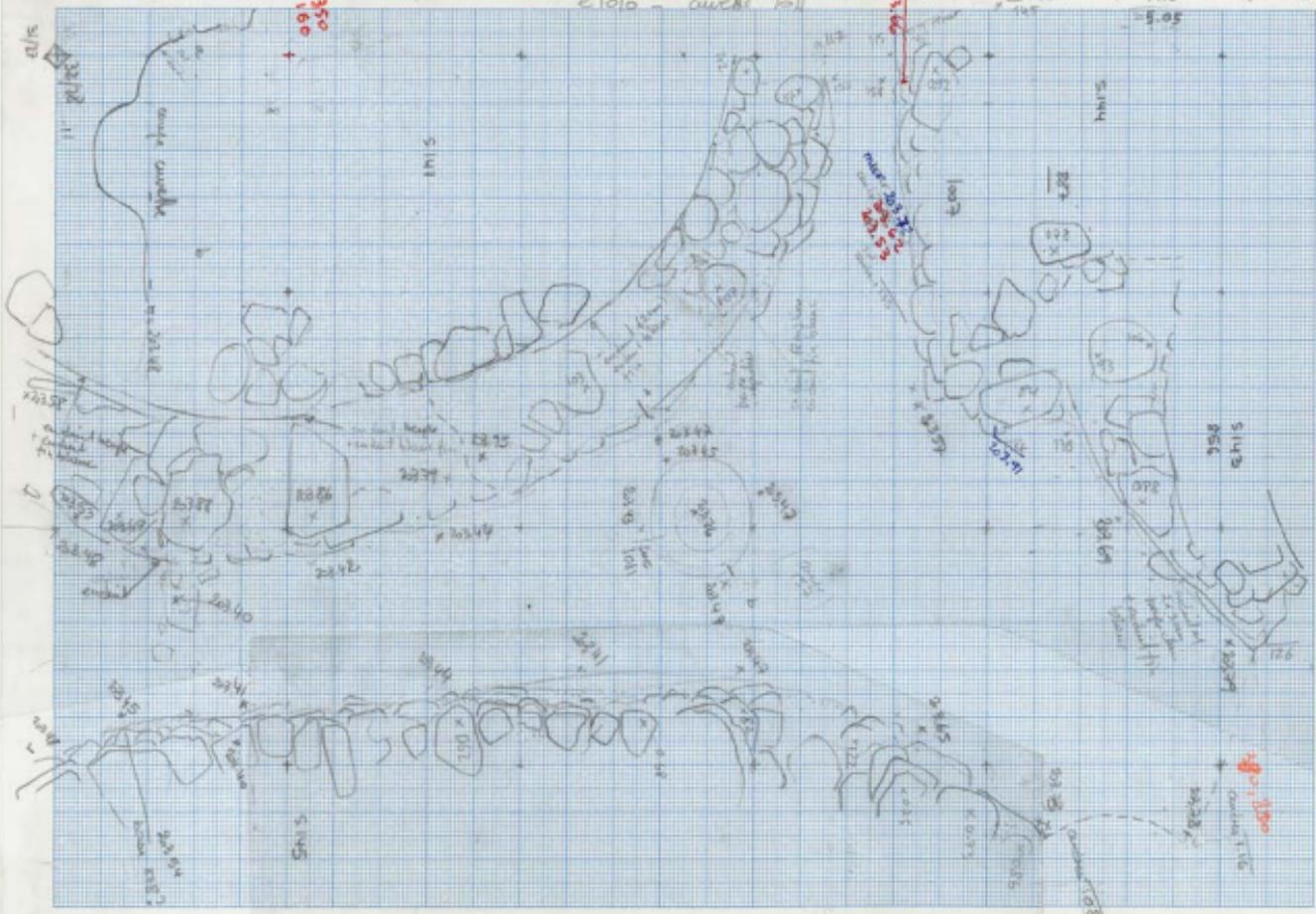
145

29.75

1.10

8.05

H = 205.05



211
151

211
151

5